Neighborhood Meeting #3 Central Avenues Improvements Phase 2

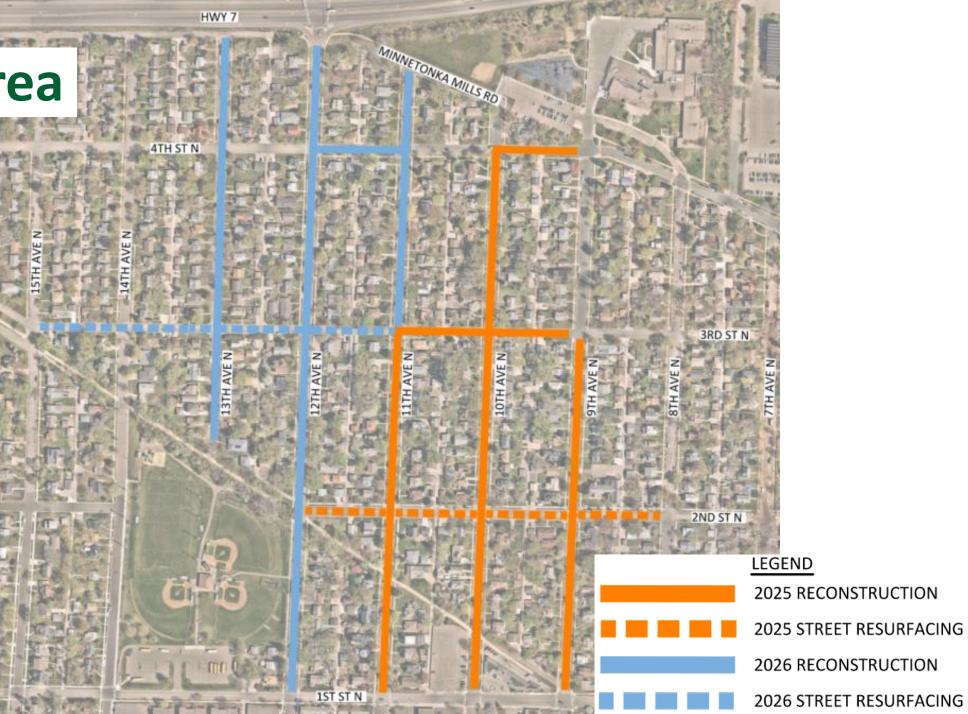


City of Hopkins January 29, 2025





Project Area





Utility Improvements: Sanitary Sewer & Watermain







Sanitary Sewer – 11th Ave N 100 Block







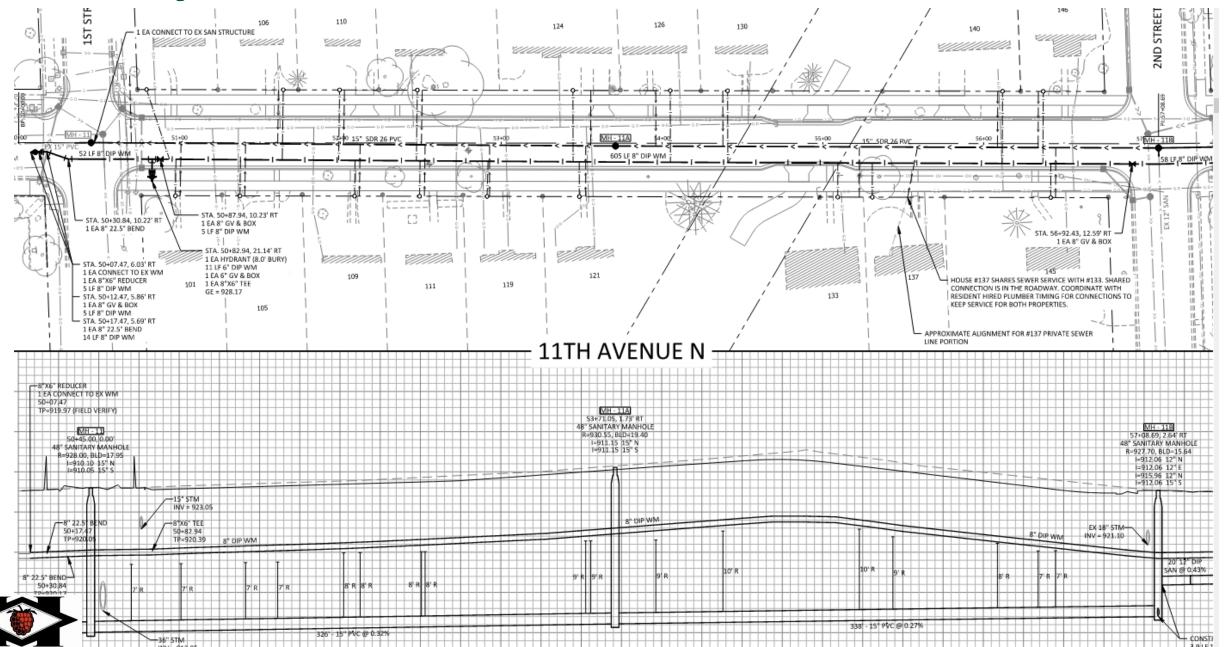
Hopkins 11th Ave S MH 12-1 -> MH 12-1A

Survey Abandoned CAMERA BLOCKED, SAG IN LINE

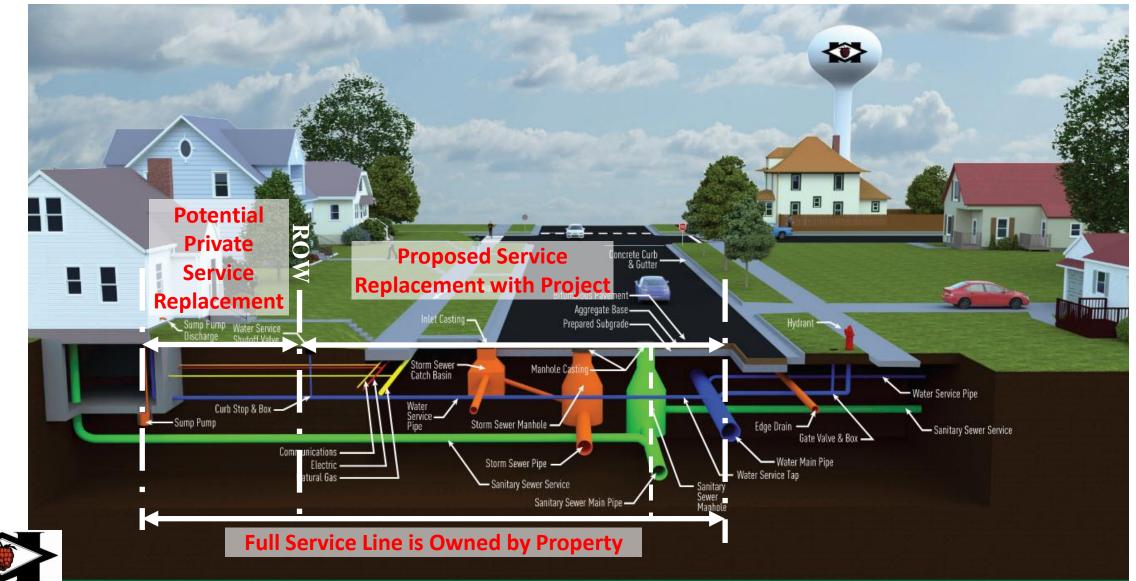





Sanitary Sewer – 11th Ave N 100 Block Cont.



Service Line Replacement



Infiltration Basin – Stormwater Management



Proposed Street Widths

Updated Proposed Street Widths:

- Feasibility and Open House #2:
 - All 28' wide proposed except 12th Ave and 4th St
- Public Improvement Hearing
 - Increased 9th Ave and 100 blocks of 10th/11th Ave to 32' wide proposed
 - Increased other blocks of 10th/11th Ave to 30' wide
- Final Design
 - Increased all blocks of $10^{th}/11^{th}$ Ave to 32' wide
 - One exception is 11th Ave N 400 block which remains at 30' wide proposed – only 31' existing

Existing & Proposed Street Widths			
Street Segment	Existing Width	Proposed Width	
9 th Ave N, 1 st St N to 3 rd St N	35'	32' 28'	
10 th Ave N, 1 st St N to 2 nd St N	36'	32' 28'	
10 th Ave N, 2 nd St N to 4 th St N	36'	32' 30' <u>28'</u>	
11 th Ave N, 1 st St N to 2 nd St N	35'	32' 28'	
11 th Ave N, 2 nd St N to 4 th St N	35'	32' 30' <u>28'</u>	
11 th Ave N, 4 th St N to Mtka Mills Rd	31'	30' 28'	
12 th Ave N, 1 st St N to Hwy 7	36′	36'	
13 th Ave N, Trail to S. Service Dr.	36'	28'	
3 rd St N, 9 th Ave N to 11 th Ave N	30'	28'	
4 th St N, 9 th Ave N to 10 th Ave N	36'	34'	
4 th St N, 11 th Ave N to 12 th Ave N	36'	34'	
3 rd St N, 11 th Ave N to 15 th Ave N	Reclaim & Resurface		
2 nd St N, 8 th Ave N to 12 th Ave N	Mill & Overlay		





Parking Counts

Parking Counts during month of December:

- 23 counts for each block
 - Different times during the day and different days of the week
 - Included early mornings, nights, school pickup, and weekends
 - Included special events such as Sunday Morning Church Services and shows at the Center for the Arts
- 9th Ave has the most parked cars
 - Sunday Morning Church Services
 - 100 block of 9th Ave consistently over 10 cars
- All other blocks had relatively low counts
 - Never more than 10 cars on one block
- No block reached its parking capacity
 - Each block can fit at least 24 parked cars
- Special events did not have major impact
 - Sunday Church Services is the one exception, but still within capacity and is a short duration with less commuter traffic

Parking Counts – December 2024				
Street Segment	Average /	Max /	Max Count	
	Block	Block	Day & Time	
9 th Ave N, 1 st St to 2 nd St	12.5	21	Sun AM	
9 th Ave N, 2 nd St to 3 rd St	7.5	11	Sun AM	
9 th Ave N, 3 rd St to 4 th St	4.5	7	Tue AM	
Minnetonka Mils Rd @ School	5	8	Tue PM	
4 th St N, 9 th Ave to 10 th Ave	0.5	2	Sun AM	
10 th Ave N, 1 st St to 2 nd St	5	7	Thu AM	
10 th Ave N, 2 nd St to 4 th St	1.5	4	Thu PM	
11 th Ave N, 1 st St to 2 nd St	4	5	Wed PM	
11 th Ave N, 2 nd St to 4 th St	4.5	8	Wed PM	





Street Widths & Parking











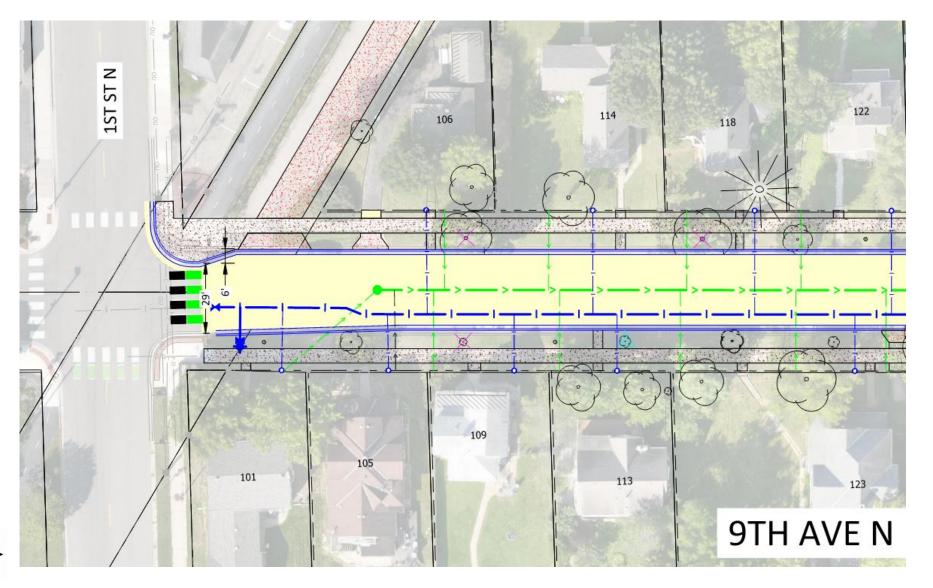
Pedestrian Improvements

- 13th Ave N 400 Block
 - Survey sent out to residents to gather input on the possibility of removing the existing sidewalk
 - Lack of support to remove the sidewalk and support to keep the sidewalk
 - Sidewalk to be reconstructed/replaced along with the street improvements
- Regional Trail Crossings
 - Added curb bumpout at NE corner of 9th Ave and 1st St N
 - Added curb bumpouts at 10th Ave and 11th Ave mid-block crossings
 - Added sidewalk crossing to the north leg of 12th Ave and 2nd St
- Intersection Curb Bumpouts
 - 10th Ave/4th St and 12th Ave/4th St no change from last meeting
 - Added curb bumpouts on the north leg of 9th Ave & 2nd St





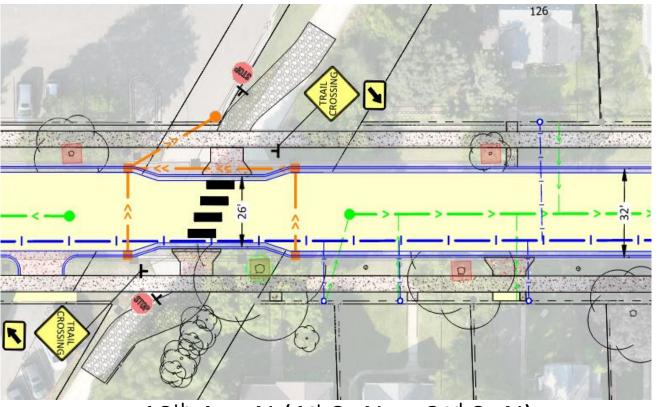
Regional Trail Crossing Improvements



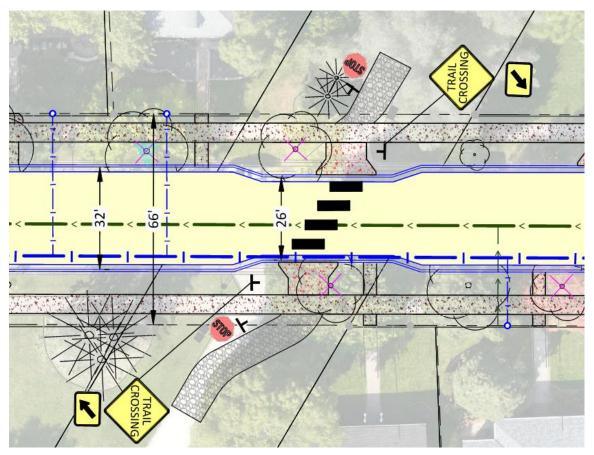




Regional Trail Crossing Improvements Cont.



10th Ave N (1st St N to 2nd St N)

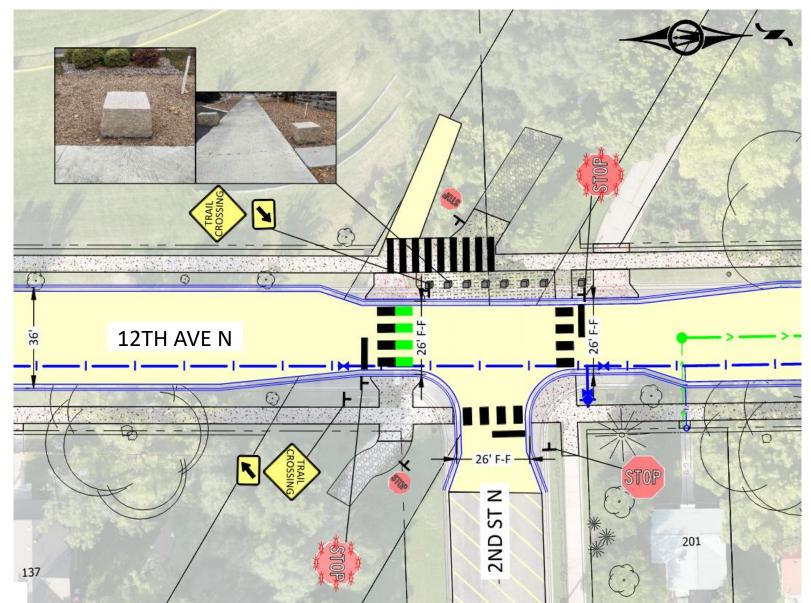


11th Ave N (1st St N to 2nd St N)



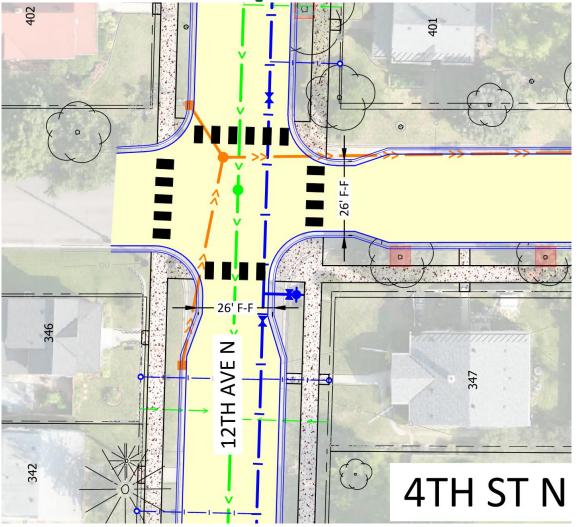


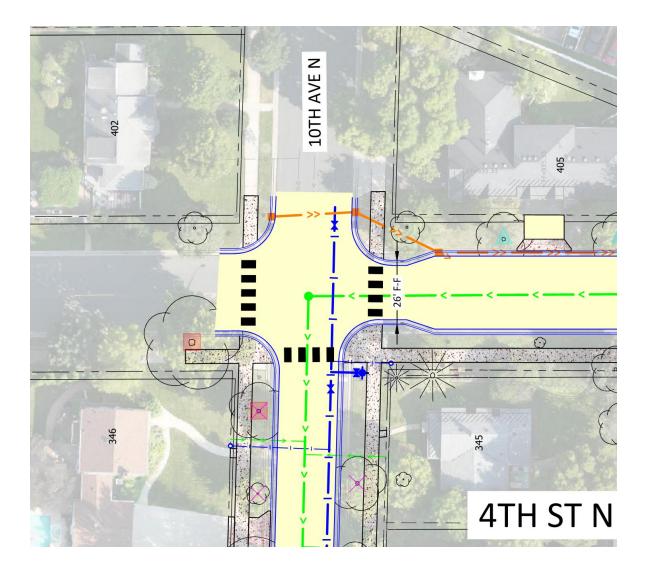
12th Ave N & 2nd St N Intersection Improvements





Curb Bumpouts

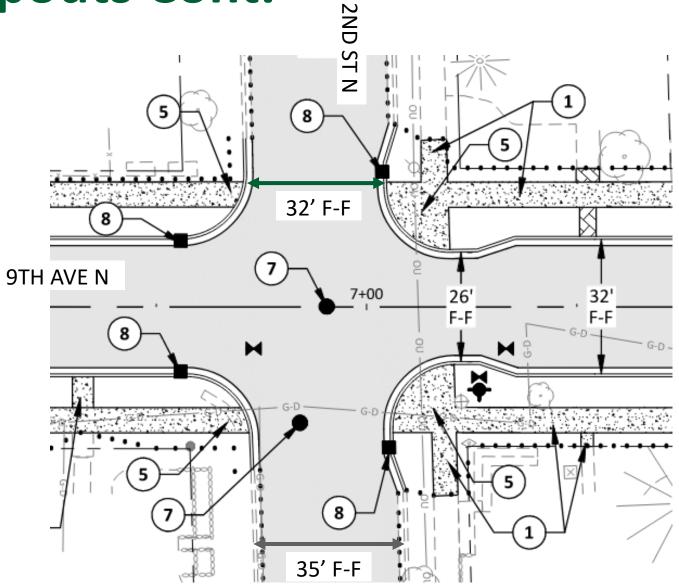








Curb Bumpouts Cont.





Project Schedule

January 29, 2025 – Neighborhood Meeting 3

February 4, 2025 – City Council Meeting

• Approve final plans and authorize bidding

March 7, 2025 – Open Bids

March 18, 2025 – City Council Meeting

• Council orders public hearing on assessments

Early April 2025 – Neighborhood Meeting 4

April 15, 2025 – City Council Meeting

• Conduct public hearing on assessments and consider adopting assessments; Award contract

May 2025 – Begin Construction

November 2026 – Construction Complete





Construction Phasing

Phase 1 – 2025 Construction

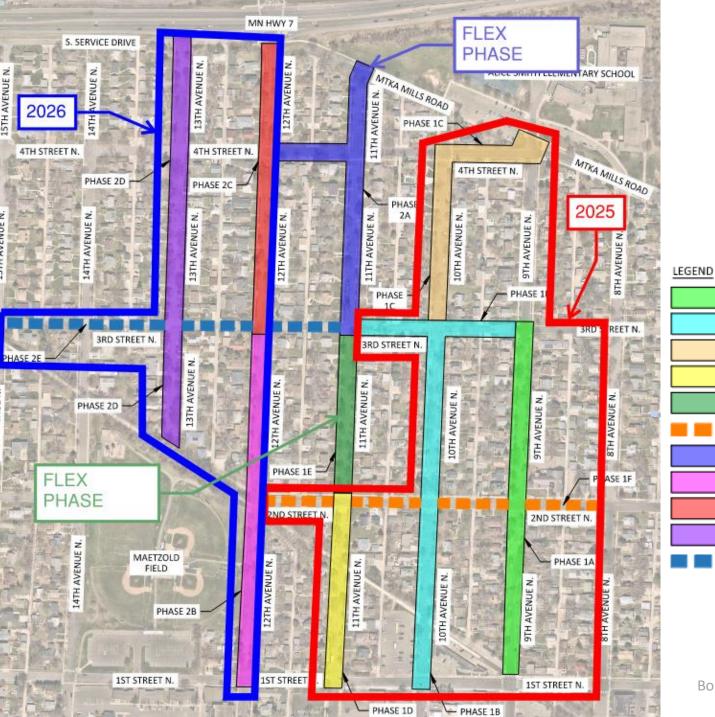
• Subphases outlined in Red

Phase 2 – 2026 Construction

• Subphases outlined in Blue

Flex Phases – 2025 or 2026

- $1E 11^{th}$ Ave, 2^{nd} to 3^{rd}
 - Tentative schedule is Fall 2025
 - Could push back to Spring 2026
- 2A 11th Ave, 3rd to Mtka Mills and 4th St, 11th to 12th
 - Tentative schedule is Spring 2026
 - Could move up to Fall 2025



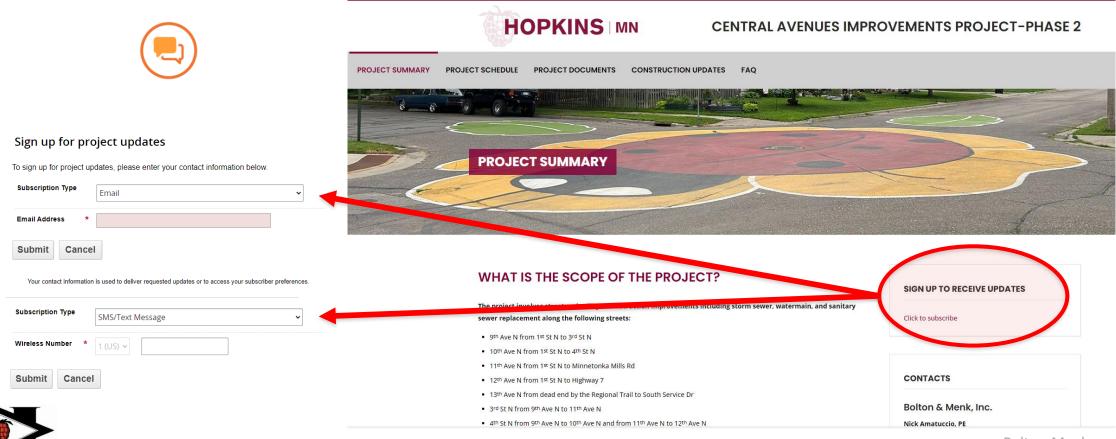




Project Communication

Bolton & Menk Project Website

www.HopkinsAvenuesProject.com



Thank You! Any Questions?

Nick Amatuccio, PE Project Manager nickam@bolton-menk.com 612-965-3926

Eric Klingbeil, PE City Engineer eklingbeil@hopkinsmn.com 952-548-6357 Josh Hrabe

Construction Manager

joshhr@bolton-menk.com 612-965-2473





Real People. Real Solutions.