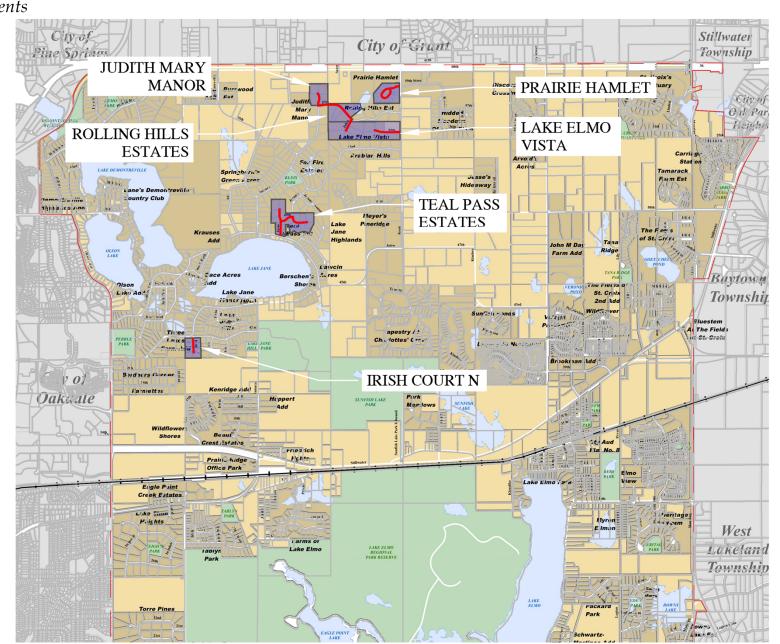


2025 Street and Utility Improvements

2025 STREET AND UTILITY IMPROVEMENTS APPROVE PRELIMINARY DESIGN AND AUTHORIZE FINAL DESIGN PHASE SERVICES



PROJECT LOCATION MAP 2025 STREET IMPROVEMENTS





PROJECT SCHEDULE

2025 Street and Utility Improvements	
SEPTEMBER 17, 2024	Council authorizes Preliminary Design, Geotechnical Services, and Preparation of a Feasibility Report.
JANUARY 28 & 29, 2025	Neighborhood informational meetings on scope of improvements.
FEBRUARY 18, 2025	Presentation of Preliminary Design Findings and Recommendations. Authorize preparation of Plans and Specifications.
MARCH 18, 2025	Council accepts the Feasibility Report and Calls for Public Hearing. Council approves Plans and Specifications and orders Advertisement for Bids.
APRIL 22, 2025	Project Bid Date: Receive Contractor Bids
APRIL 24, 2025	Neighborhood informational meetings on Preliminary Assessments
MAY 6, 2025	Public Improvement Hearing. Council Orders the Improvement (4/5th Vote). Council Accepts Bids and Awards Contract.
MAY, 2025	 Conduct Pre-Construction Meeting and Issue Notice to Proceed. SEPTEMBER 12, 2025 Substantial Completion OCTOBER 31, 2025 Final Completion

^{*}Final Assessment Hearing Schedule TBD



COUNCIL DIRECTION REQUEST

2025 Street and Utility Improvements

Staff is seeking input from the City Council on the final design scope.

Extend City drinking water and fully reconstruct the roadway

OR

 Do not extend City drinking water. Reclaim and pave the street as a lower cost project with lower assessments

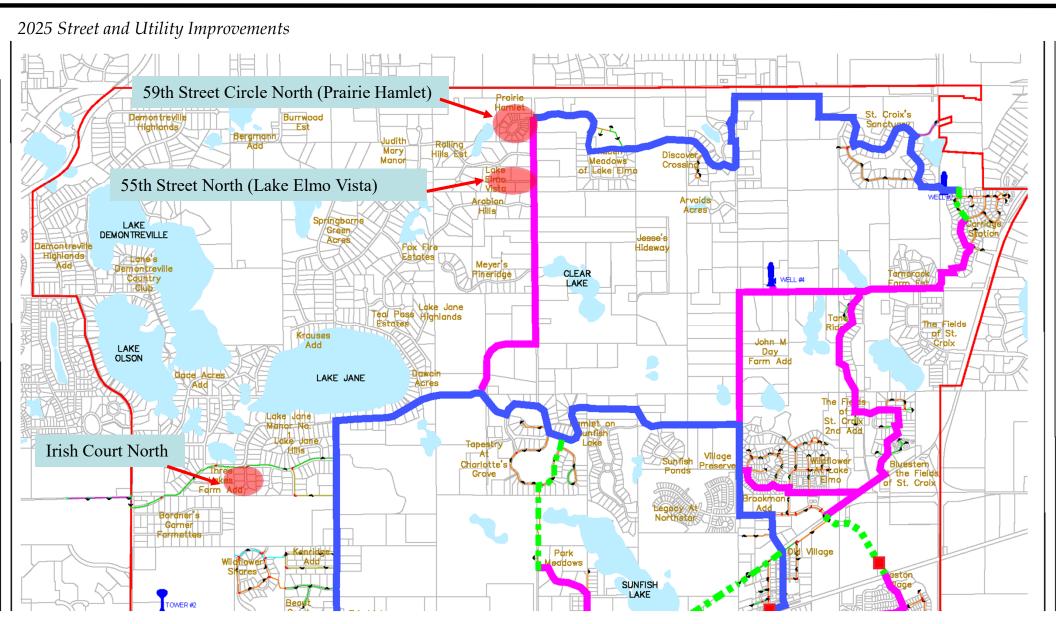


SCOPE OF IMPROVEMENTS

- Street and Drainage Improvements to public streets
- Geotechnical investigation supports reclamation of the existing roadway to improve the streets in all areas if watermain is not installed.
- Replace existing asphalt curb with new concrete curb and gutter
- Inspect and repair existing storm sewer including review of extensions as recommended by the engineer.
- NO sanitary sewer extension as part of this project Project areas are outside of MUSA
- Potential watermain extension areas:
 - 59th Street N (Prairie Hamlet)
 - 55th Street N east of Keats Ave N (Lake Elmo Vista)
 - Irish Court N



POTENTIAL WATERMAIN EXTENSIONS





NEIGHBORHOOD MEETINGS HELD

- Neighborhood meetings were held to present cost information associated with City drinking water versus reclamation project.
- PFAS hits around each neighborhood.
- 59th Street N (Prairie Hamlet) Handful of owners attended.
- 55th Street N east of Keats Ave N (Lake Elmo Vista) No attendees.
- Irish Court N Two property owners attended. Feedback from one property in favor of water extension and roadway reconstruction.



COST INFORMATION – WATER EXTENSION

2025 Street and Utility Improvements

55TH STREET N (LAKE ELMO VISTA)

- 5 Assessable Units (water) and 5.5 Assessable Units (street)
 - One corner lot parcel uses 55th Street for access.
- Residential properties: Assessed per unit method.
- Water assessed 100% total project costs.
- Streets assessed 30% total project costs.

Proposed Improvement	Total Estimated	CITY SHARE OF	ESTIMATED PER UNIT
Proposed improvement	Project Costs	PROJECT COST	ASSESSED RATE
Watermain Improvements	\$230,000	\$0	\$46,000
Street Reconstruction	\$821,000	\$574,600	\$44,800 \$22,400 @ 50%

- \$3,000 Water Availability Charge (WAC) per connection.
- \$1,000 Water Connection Charge per connection.
- \$423.65 Meter Fee (3/4" meter).
- \$60 Permit Fee.
- Cost to connect your house to the stub left in the field.



COST INFORMATION – ROAD RECLAMATION

2025 Street and Utility Improvements

55TH STREET N (LAKE ELMO VISTA)

- 5.5 Assessable Units (street)
- Residential properties: Assessed per unit method.
- Streets assessed 30% total project costs.

Proposed Improvement	Total Estimated	CITY SHARE OF	ESTIMATED PER UNIT
	Project Costs	PROJECT COST	ASSESSED RATE
Street Reclamation	\$408,000	\$285,350	\$22,300 \$11,150 @ 50%



COST INFORMATION – WATER EXTENSION

2025 Street and Utility Improvements

59th CT N (PRAIRIE HAMLET NEIGHBORHOOD)

- 16 Assessable Units (water) and 17 Assessable Units (street)
- Residential properties: Assessed per unit method.
- Water assessed 100% total project costs.
- Streets assessed 30% total project costs.

Dranged Improvement	Total Estimated	CITY SHARE OF	ESTIMATED PER UNIT
Proposed Improvement	Project Costs	PROJECT COST	ASSESSED RATE
Watermain Improvements	\$340,000	\$0	\$21,250
Street Reconstruction	\$958,000	\$670,700	\$16,900

- \$3,000 Water Availability Charge (WAC) per connection.
- \$1,000 Water Connection Charge per connection.
- \$423.65 Meter Fee (3/4" meter).
- \$60 Permit Fee.
- Cost to connect your house to the stub left in the field.



COST INFORMATION – ROAD RECLAMATION

2025 Street and Utility Improvements

59th CT N (PRAIRIE HAMLET NEIGHBORHOOD)

- 17 Assessable Units (street)
- Residential properties: Assessed per unit method.
- Streets assessed 30% total project costs.

Proposed Improvement	Total Estimated	CITY SHARE OF	ESTIMATED PER UNIT
Troposed improvement	Project Costs	PROJECT COST	ASSESSED RATE
Street Reclamation	\$437,000	\$305,250	\$7,750



COST INFORMATION – WATER EXTENSION

2025 Street and Utility Improvements

IRISH COURT NEIGHBORHOOD

- 7 Assessable Units (water) and 7 Assessable Units (street)
- Residential properties: Assessed per unit method.
- Water assessed 100% total project costs.
- Streets assessed 30% total project costs.

Dranged Improvement	Total Estimated	CITY SHARE OF	ESTIMATED PER UNIT
Proposed Improvement	Project Costs	PROJECT COST	ASSESSED RATE
Watermain Improvements	\$144,200	\$0	\$20,600
Street Reconstruction	\$585,000	\$409,300	\$25,100

- \$3,000 Water Availability Charge (WAC) per connection.
- \$1,000 Water Connection Charge per connection.
- \$423.65 Meter Fee (3/4" meter).
- \$60 Permit Fee.
- Cost to connect your house to the stub left in the field.



COST INFORMATION – ROAD RECLAMATION

2025 Street and Utility Improvements

IRISH COURT NEIGHBORHOOD

- 7 Assessable Units (street)
- Residential properties: Assessed per unit method.
- Streets assessed 30% total project costs.

Proposed Improvement	Total Estimated	CITY SHARE OF	ESTIMATED PER UNIT
Troposed improvement	Project Costs	PROJECT COST	ASSESSED RATE
Street Reclamation	\$248,000	\$173,100	\$10,700



OTHER NEIGHBORHOODS

2025 Street and Utility Improvements

55TH ST N / 57TH ST N / JULEP WAY N

- Geotechnical Investigation supports reclamation of the existing roadway.
- Total project cost is estimated to be \$757,000.
- Assessment information will be presented with the Feasibility Report at a later date, but the estimated assessment range is \$14,000 to \$15,500 per unit based on preliminary calculations.

JASPER AVE / 49TH ST / JEROME AVE (TEAL PASS ESTATES)

- Geotechnical Investigation supports reclamation of the existing roadway.
- Total project cost is estimated to be \$759,000.
- Assessment information will be presented with the Feasibility Report at a later date, but the estimated assessment range is \$16,000 to \$17,500 per unit based on preliminary calculations.



TOTAL PROJECT COSTS

Proposed Improvement	CIP	PRELIMINARY DESGIN
Street Reclamation	\$2,620,000	\$2,609,000
Water Extension (100% Assessed)	\$320,000	\$714,200

- The Capital Improvement Plan budget is based on all streets being reclaimed.
- If water extension is selected in one or all areas the costs to fully reconstruct the streets are higher than what is presented in the Capital Improvement Plan.
 - Street Reconstruction (3 neighborhoods) + Street Reclamation (2 neighborhoods) is estimated to be \$3,880,000



- Staff is recommending barrier curb (B418) to be installed in all neighborhoods with drop downs at driveway locations.
- Restrict parking on all cul-de-sacs and turn around areas.
- Restrict parking to one side only along roads 24-feet wide which includes 59th Street Court, 55th Street, and Julep Way. Install no parking signs per policy.

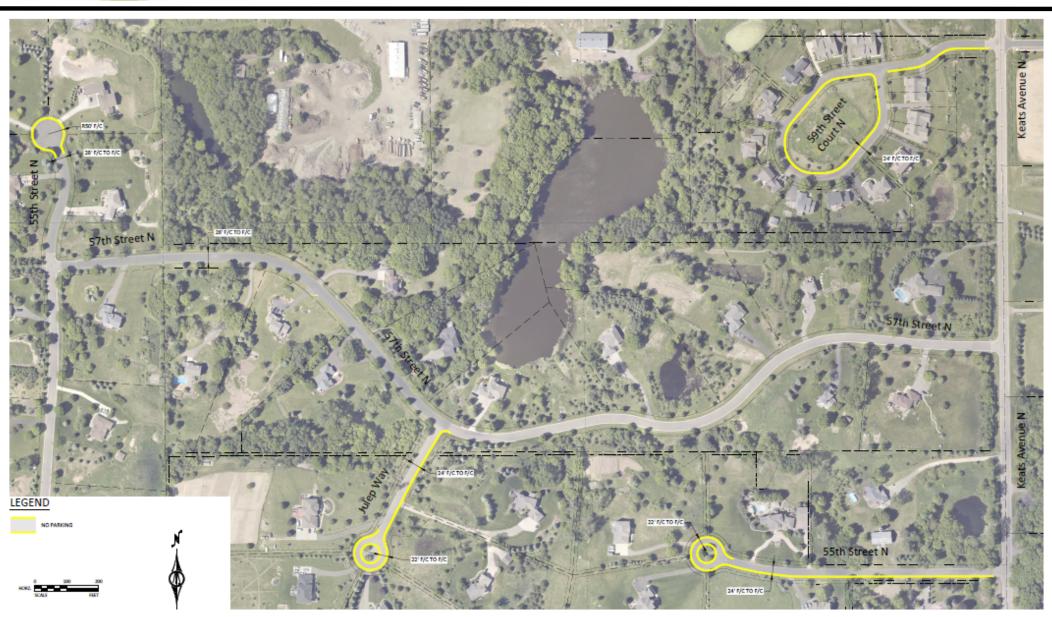














STAFF RECOMMENDATION

- Staff recommends improving the streets with a reclamation approach with new concrete curb and gutter (barrier curb) and drainage repairs and extensions.
- Staff does not recommend extending City water due to the costs and limited feedback from property owners in support.
- Authorize Bolton & Menk to complete final design for a not to exceed budget of \$121,500 for the reclamation of the existing streets.



QUESTIONS? / REQUESTED COUNCIL ACTION

2025 Street and Utility Improvements



It is recommended that the City Council consider approving the preliminary design findings and recommendations and authorize final design for the 2025 Street and Utility Improvements to be completed by Bolton and Menk, Inc. in the not to exceed amount of \$121,500.